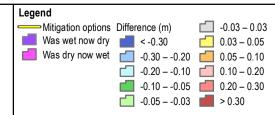




	POSITION	NAME	SIGNATURE
	PREPARED	E. SYMONS	
	MAPPED	E. M ^c COWAN	
	CHECKED	A. CHAPMAN	
4	APPROVED	H. BETTS	





SHIRE for all for all fine for the fine fore

^	0	0.5	1	1.5
V		kilometres		
		Scale at A3	- 1:37,500)

While every care is taken to ensure the accuracy of this data, the Banana Shire Council, the Departm of Natural Resources and Mines and/or contributors to this publication, makes no representations: warranties about its accuracy, reliability, completeness or suitability for any particular purpose and disclaims at responsibility and all liability (including without limitation, liability in negligence) for all expenses, losses, damages (including indirect or subsequent damage), and costs which you nicure as a result of the data being inaccurate or incomplete in any way or for any reason. Data mun not be used for direct marketing or be used in breach of privacy laws.

This map contains data that is 0° the State of Queensland (Department of Natural Resources and Mines) 2015, 6° Banana Shire Council 2015, imagery 6° SRNI and partners.

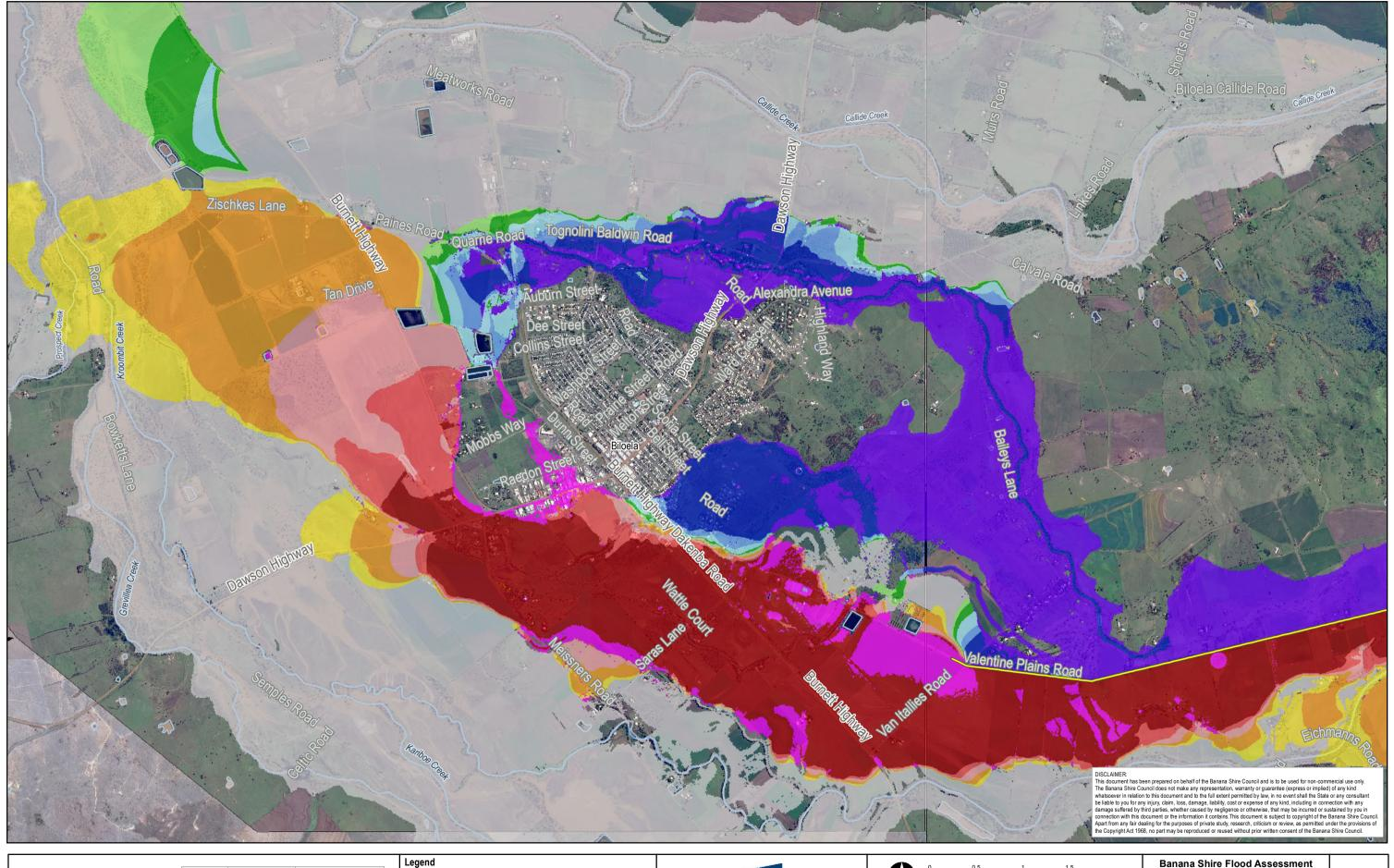
Model Result CAL_10m_100y_CC_Mingston_combastion_101_minus_Exist_100_n

Banana Shire Flood Assessment
Biloela Mitigation Options
Difference in Maximum Flood Depth
between Levee Combination
and Existing Case
1% AEP plus Climate Change Event

01-CA-624

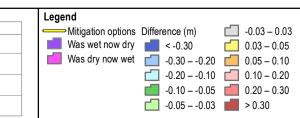
1/09/2016

0





	POSITION	NAME	SIGNATURE
	PREPARED	E. SYMONS	
	MAPPED	E. M ^c COWAN	
	CHECKED	A. CHAPMAN	
2	APPROVED	H. BETTS	







Biloela Mitigation Options
Difference in Maximum Flood Depth
between Raising Valentine Plains Road
and Existing Case
1% AEP plus Climate Change Event

01-CA-642

1/09/2016

0

lity: Biloela Projection: GDA 1994 MGA Zone 56

disclaims all responsibility and all liability (including without limitation, liability in negligen or all expenses, losses, damages (including indirect or subsequent damage), and costs which incur as a result of the data being inaccurate or incomplete in any way or for any reason. Da not be used for direct marketing or be used in breach of privacy laws. This map contains data that is © The State of Queensland (Department of Natural Resou and Mines) 2015. © Banana Shire Council 2015, imagery © ESRI and partners. Model Result CAL_10m_100y_CC_Miligation_kroombit_101_minus_Exist_100_h