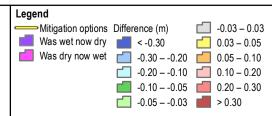




	POSITION	NAME	SIGNATURE
	PREPARED	E. SYMONS	
	MAPPED	E. M ^c COWAN	
	CHECKED	A. CHAPMAN	
0	APPROVED	H. BETTS	
0	APPROVED	H. BETTS	





ity: Jambin Projection: GDA 1994 MGA Zone





cale at A3 - 1:7.500

While every care is taken to ensure the accuracy of this data, the Banana Shirie Council, the Departme of Natural Resources and Mines and/or contributions to this publication, makes no representations or warranties about its accuracy, reliability, completeness or suitability for any particular purpose and disclaims all responsibility, and all liability (including without imiration, liability in negligence) for all expenses, losses, damages (including indirect or subsequent damage), and costs which you mi incur as a result of the data being inaccurate or incomplete in any way or for any reason. Data must not be used for direct marketing or be used in breach of privacy laws.

This map contains data that is C The State of Queensiand (Department of Natural Resources)

Jambin Mitigation Options
Difference in Maximum Flood Depth
between Jambin Hotel Levee
and Existing Case

1% AEP plus Climate Change Event

01-CA-660

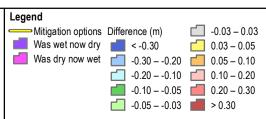
1/09/2016

0





	POSITION	NAME	SIGNATURE
	PREPARED	E. SYMONS	
	MAPPED	E. M ^c COWAN	
	CHECKED	A. CHAPMAN	
'8	APPROVED	H. BETTS	





nbin **Projection:** GDA 1994 MGA Zone





cale at A3 - 1:7.500

While every care is taken to ensure the accuracy of this data, the Banana Shire Council, the Departme of Natural Resources and Mines and/or contributors to this publication, makes no representations or warrantes about its accuracy, reliability, completeness or suitability for any particular purpose and disclaims all responsibility and all liability (including without limitation, liability in negligence) for all expenses, losses, damages (including indirect or subsequent damage), and costs which your incur as a result of the data being inaccurate or incomplete in any way or for any reason. Data must not be used for direct markeling or be used in breach of privacy Jackson. This map contains data that is © The State of Queensland (Department of Natural Resources and Mines) 2015, © Banana Shire Council 2015, Imagey © ESRI and partners.

Model Result CAL_10m_100y_CC_Mitigation_Jambin1_101_minus_Exist_100_h

Jambin Mitigation Options
Difference in Maximum Flood Depth
between Burnett Highway Bridge
Extension and Existing Case
1% AEP plus Climate Change Event

1/00/0040

01-CA-678


1/09/2016

0





	POSITION	NAME	SIGNATURE
	PREPARED	E. SYMONS	
	MAPPED	E. M ^c COWAN	
	CHECKED	A. CHAPMAN	
6	APPROVED	H. BETTS	





ity: Jambin Projection: GDA 1994 MGA Zone





cale at A3 - 1:7.500

While every care is taken to ensure the accuracy of this date, the Banana Shirie Council, the Departme of Natural Resources and Mines and/or confributors to this publication, makes no representations to warranties about its accuracy, reliability, completeness or suitability for any particular purpose and disclaims all responsibility and all liability (including without imiration, liability in negligence) for all expenses, losses, damages (including indirect or subsequent damage), and costs which you mi incur as a result of the data being inaccurate or incomplete in any way or for any reason. Data must not be used for direct marketing or be used in breach of privacy laws.

This map contains data that is 6 The State of Queenstand (Department of Natural Resources)

Banana Shire Flood Assessment
Jambin Mitigation Options
Difference in Maximum Flood Depth
between Burnett Highway Lowering
and Existing Case
1% AEP plus Climate Change Event

01-CA-696

1/09/2016

C