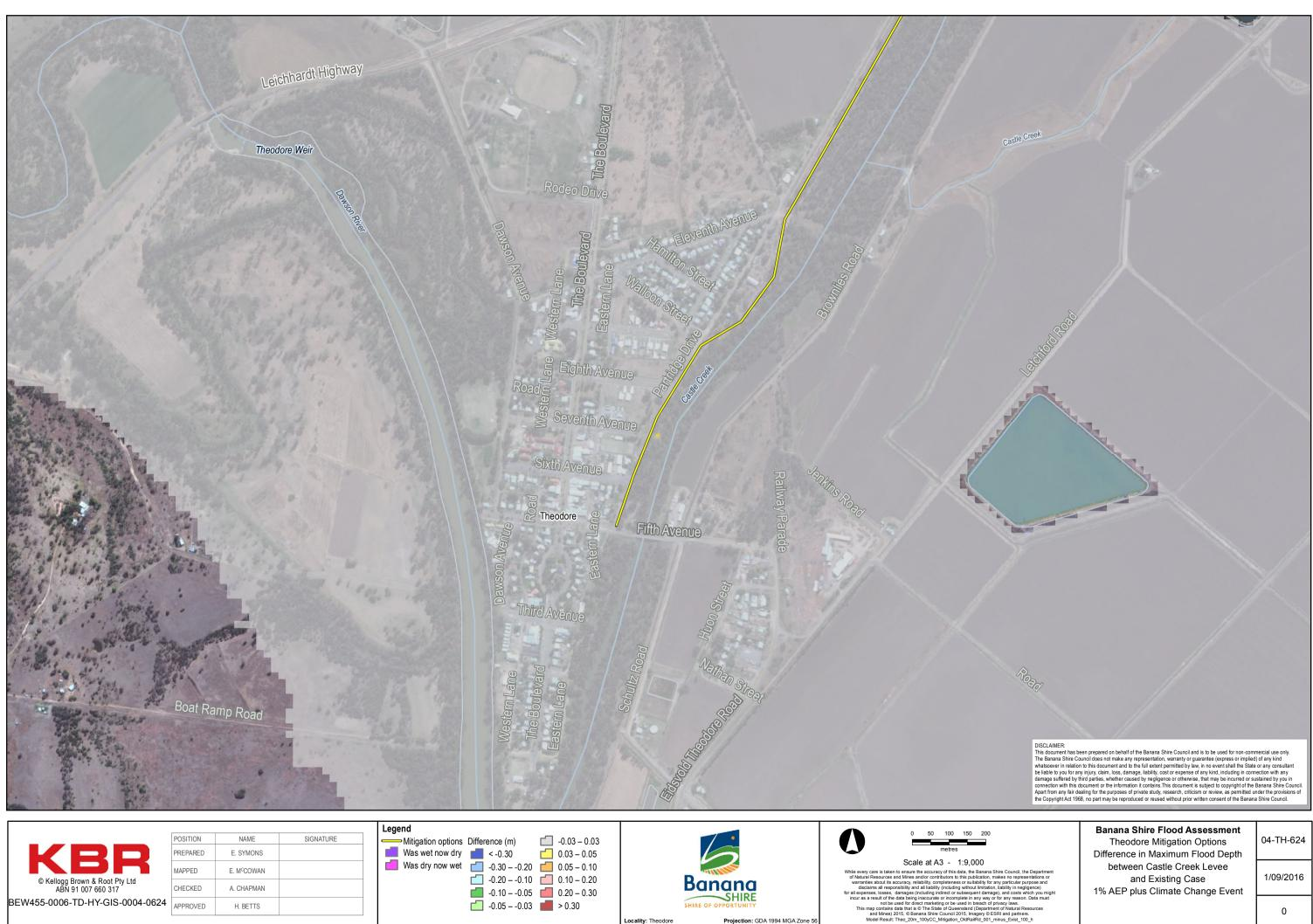
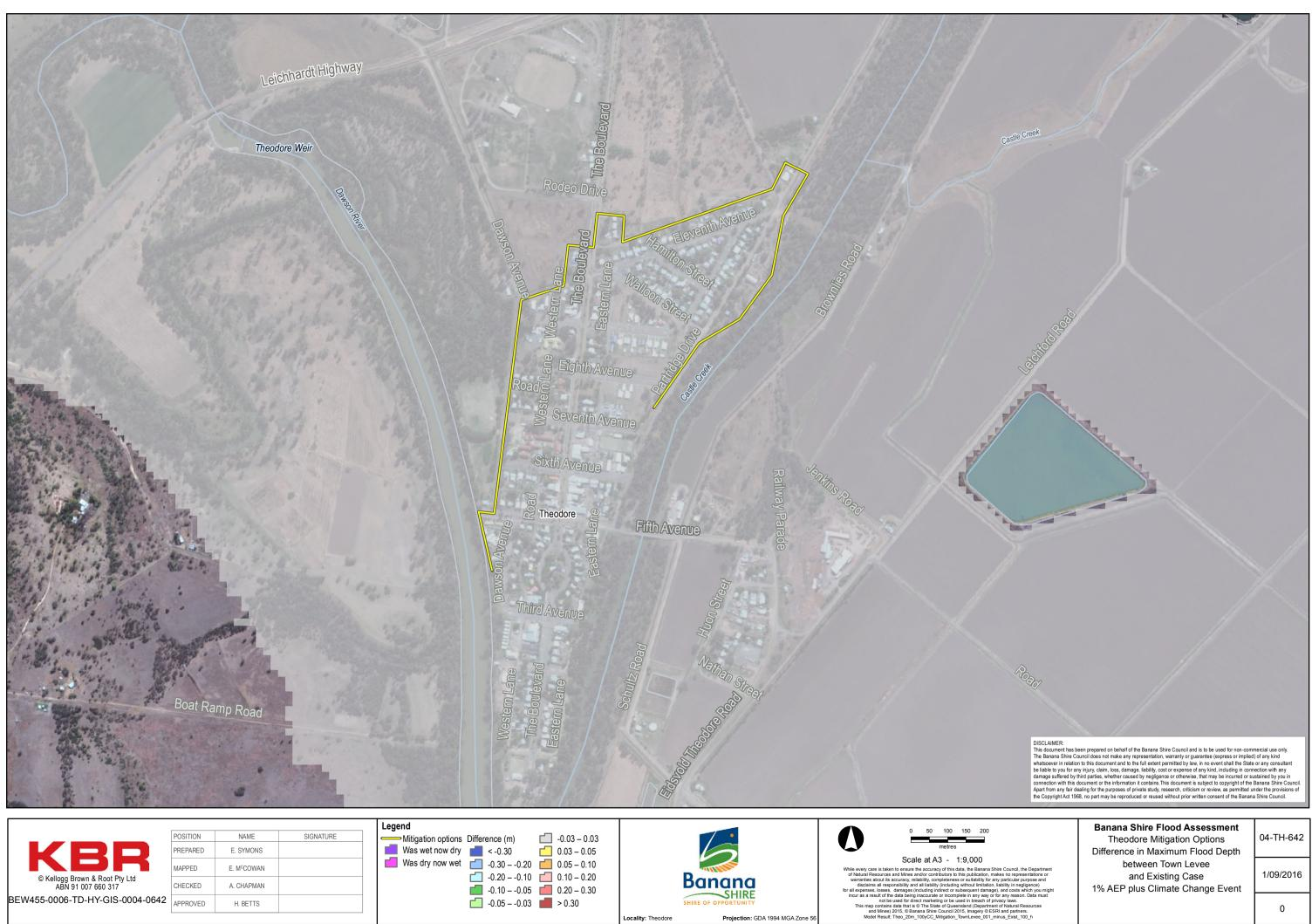


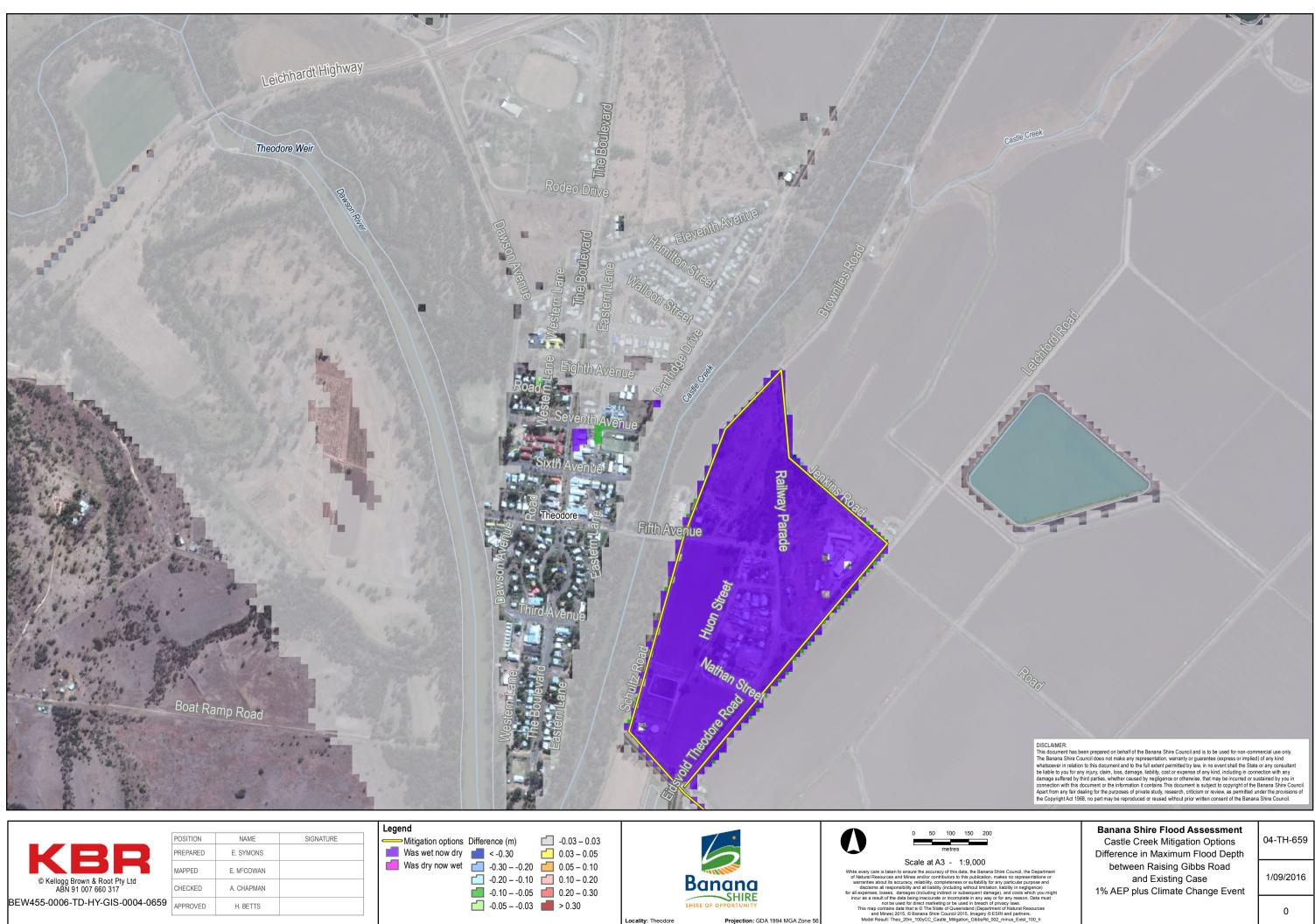
				Legend			0 50 100 150 200
	POSITION	NAME	SIGNATURE	Mitigation options Difference (m)			
	PREPARED	E. SYMONS		Was wet now dry dry -0.30 0.03 - 0.05		6	metres
NDR	MAPPED	E. M <sup>c</sup> COWAN		└────────────────────────────────────			Scale at A3 - 1:9,000 While every care is taken to ensure the accuracy of this data, the Banana Shire
© Kellogg Brown & Root Pty Ltd ABN 91 007 660 317	CHECKED	A. CHAPMAN		0.20 − -0.10 0.10 − 0.20 0.10 − -0.05 0.20 − 0.30		Banana	of Natural Resources and Mines and/or contributors to this publication, makes warranties about its accuracy, reliability, completeness or suitability for any p disclaims all responsibility and all liability (including without limitation, liab for all expenses, losses, damages (including indirect or subsequent damage), a
BEW455-0006-TD-HY-GIS-0004-0606	APPROVED	H. BETTS		<u>-0.05</u> 0.03 <b>- &gt; 0.30</b>		SHIRE SHIRE OF OPPORTUNITY	incur as a result of the data being inaccurate or incomplete in any way of or a not be used for direct marketing or be used in breach of privac This map contains data that is © The State of Queensland (Department of and Mines) 2015, © Banana Shire Council 2015, magery © ESRI a
					Locality: Theodore	Projection: GDA 1994 MGA Zone 56	



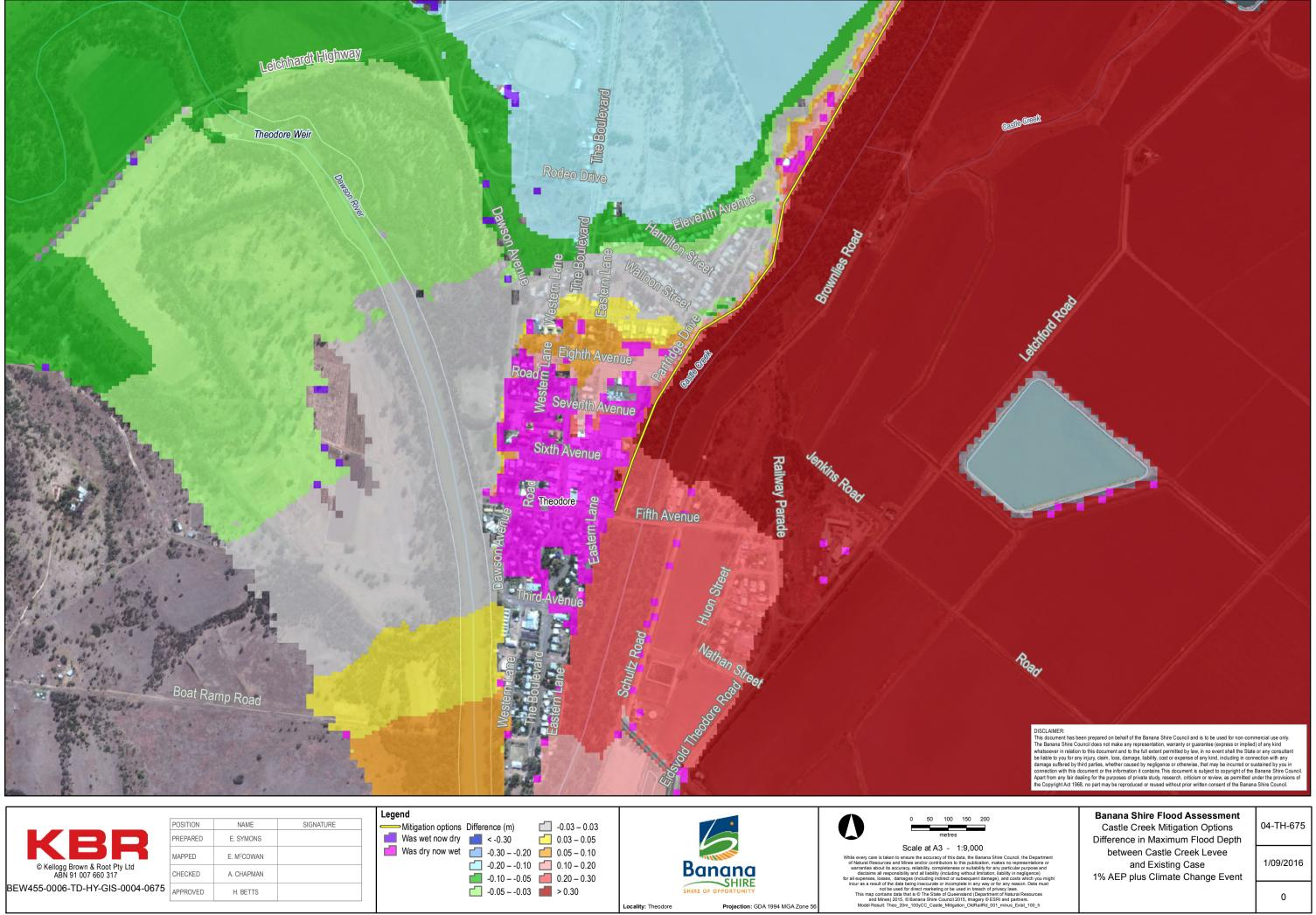
				Legend					0 50 100 150 200
	POSITION	NAME	SIGNATURE	Mitigation options	s Difference (m)	-0.03 - 0.03		•	
	PREPARED	E. SYMONS		Was wet now dry	/ 📕 < -0.30	0.03 – 0.05		6	metres
NDR	MAPPED	E. M <sup>C</sup> COWAN		Was dry now wet		20 📋 0.05 – 0.10			Scale at A3 - 1:9,000 While every care is taken to ensure the accuracy of this data, the Banana Shire
© Kellogg Brown & Root Pty Ltd ABN 91 007 660 317	CHECKED	A. CHAPMAN				10 🛑 0.10 – 0.20 05 🛑 0.20 – 0.30		Banana	of Natural Resources and Mines and/or contributors to this publication, makes warranties about its accuracy, reliability, completeness or suitability for any p disclaims all responsibility and all liability (including without limitation, liab for all expenses, losses, damages (including indirect or subsequent damage), and
BEW455-0006-TD-HY-GIS-0004-0624	APPROVED	H. BETTS				03 = > 0.30		SHIRE OF OPPORTUNITY	incur as a result of the data being inaccurate or incomplete in any way or for a not be used for direct marketing or be used in breach of privac This map contains data that is © The State of Queensland (Department of
							Locality: Theodore	Projection: GDA 1994 MGA Zone 56	and Mines) 2015, © Banana Shire Council 2015, Imagery © ESRI a Model Result: Theo_20m_100yCC_Mitigation_OldRailRd_001_minus



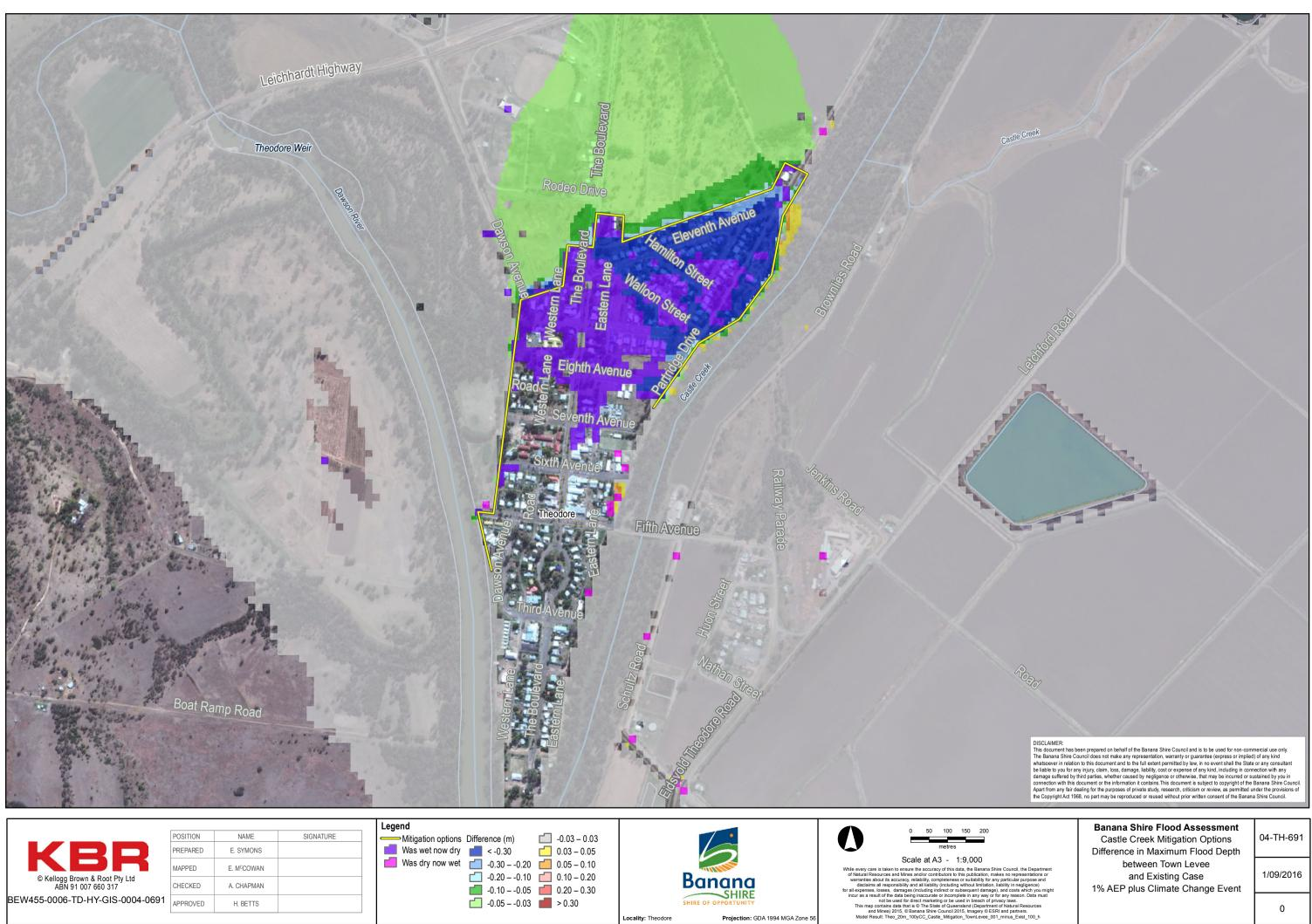
				Legend			0 50 100 150 200
	POSITION	NAME	SIGNATURE	- Mitigation options Difference (m) $-0.03 - 0.03$		•	
	PREPARED	E. SYMONS		Was wet now dry dry -0.30		6	metres
NDR	MAPPED	E. M°COWAN		Was dry now wet0.300.200.05 - 0.10			Scale at A3 - 1:9,000 While every care is taken to ensure the accuracy of this data, the Banana Shire ( of Natural Resources and Mines and/or contributors to this publication, makes
© Kellogg Brown & Root Pty Ltd ABN 91 007 660 317	CHECKED	A. CHAPMAN		$\begin{array}{c c c c c c c c c c c c c c c c c c c $		Banana	warranties about its accuracy, reliability, completeness or suitability for any pr disclaims all responsibility and all liability (including without limitation, liabi for all expenses, losses, damages (including indirect or subsequent damage), ar
BEW455-0006-TD-HY-GIS-0004-0642	APPROVED	H. BETTS		-0.050.03 = > 0.30		SHIRE OF OPPORTUNITY	incur as a result of the data being inaccurate or incomplete in any way or for a not be used for direct marketing or be used in breach of privacy. This map contains data that is ⊚ The State of Queensland (Department of 1 and Mines) 2015, ⊗ Banana Shire Council 2015, Imagery © ESRI at
					Locality: Theodore	Projection: GDA 1994 MGA Zone 56	Model Result: Theo_20m_100yCC_Mitigation_TownLevee_001_minus



				Legend						0 50 100 150 200
	POSITION	NAME	SIGNATURE	Mitigation options	Difference (m)	-0.03 - 0.03		•		0 50 100 150 200
	PREPARED	E. SYMONS		Was wet now dry	<b>-</b> 0.30	0.03 – 0.05		6		metres
NDR	MAPPED	E. M°COWAN		📕 Was dry now wet	-0.300.2	0 🗾 0.05 – 0.10				Scale at A3 - 1:9,000 ensure the accuracy of this data, the Banana Shire C
© Kellogg Brown & Root Pty Ltd					-0.20 – -0.1	0 🛑 0.10 – 0.20		Banana	of Natural Resources and warranties about its accur	Mines and/or contributors to this publication, makes aracy, reliability, completeness or suitability for any particular
ABN 91 007 660 317	CHECKED	A. CHAPMAN			-0.10 – -0.0	5 📕 0.20 – 0.30		SHIRE	for all expenses, losses, dam	bility and all liability (including without limitation, liabil nages (including indirect or subsequent damage), an ta being inaccurate or incomplete in any way or for a
BEW455-0006-TD-HY-GIS-0004-0659	APPROVED	H. BETTS			-0.05 – -0.0	3 📕 > 0.30		SHIRE OF OPPORTUNITY	not be used This map contains data	d for direct marketing or be used in breach of privacy a that is © The State of Queensland (Department of I
							Locality: Theodore	Projection: GDA 1994 MGA Zone 56		5, © Banana Shire Council 2015, Imagery © ESRI ar 20m_100yCC_Castle_Mitigation_GibbsRd_002_min



				Legend			0 50 100 150 200
	POSITION	NAME	SIGNATURE	Mitigation options Difference (m)0.03 – 0.03		•	
	PREPARED	E. SYMONS		Was wet now dry 💼 < -0.30 👘 0.03 – 0.05		6	metres
NDR	MAPPED	E. MCCOWAN		└────────────────────────────────────			Scale at A3 - 1:9,000 While every care is taken to ensure the accuracy of this data, the Banana Shire C
© Kellogg Brown & Root Pty Ltd ABN 91 007 660 317	CHECKED	A. CHAPMAN		$\begin{array}{c} \hline \hline \\ $		Banana	of Natural Resources and Mines and/or contributors to this publication, makes warranties about its accuracy, reliability, completeness or suitability for any pa disclaims all responsibility and all liability (including without limitation, liabil for all expenses, losses, damages (including indirect or subsequent damage), an
BEW455-0006-TD-HY-GIS-0004-0675	APPROVED	H. BETTS				SHIRE OF OPPORTUNITY	incur as a result of the data being inaccurate or incomplete in any way or for ar not be used for direct marketing or be used in breach of privacy This map contains data that is © The State of Queensland (Department of A and Mines) 2015, © Banana Shire Council 2015, Imagery © ESRI an
					Locality: Theodore	Projection: GDA 1994 MGA Zone 56	Model Result: Theo_20m_100yCC_Castle_Mitigation_OldRailRd_001_mir



				Legend					0 50 100 150 200
	POSITION	NAME	SIGNATURE	Mitigation options Diffe	erence (m)	-0.03 - 0.03		•	
	PREPARED	E. SYMONS		Was wet now dry	< -0.30	0.03 – 0.05		6	metres
NDR	MAPPED	E. M <sup>c</sup> COWAN			-0.300.20	0.05 – 0.10			Scale at A3 - 1:9,000 While every care is taken to ensure the accuracy of this data, the Banana Shire C of Natural Resources and Mines and/or contributors to this publication, makes
© Kellogg Brown & Root Pty Ltd ABN 91 007 660 317	CHECKED	A. CHAPMAN				0.10 – 0.20 0.20 – 0.30		Banana	warranties about its accuracy, reliability, completeness or suitability for any pa disclaims all responsibility and all liability (including without limitation, liability for all expenses, losses, damages (including indirect or subsequent damage), an
BEW455-0006-TD-HY-GIS-0004-0691	APPROVED	H. BETTS			-0.050.03			SHIRE OF OPPORTUNITY	incur as a result of the data being inaccurate or incomplete in any way or for at not be used for direct marketing or be used in breach of privacy. This map contains data that is © The State of Queensland (Department of 1 and Mnes) 2015. © Banana Shire Council 2015, Imagery © ESRI at
							Locality: Theodore	Projection: GDA 1994 MGA Zone 56	